TULSA METROPOLITAN AREA PLANNING COMMISSION

Meeting No. 2604

June 15, 2011, 1:30 PM 175 East 2nd Street, 2nd Level, One Technology Center Tulsa City Council Chamber

CONSIDER, DISCUSS AND/OR TAKE ACTION ON:

Call to Order:

REPORTS:

Chairman's Report:

Worksession Report:

Director's Report:

CONSENT AGENDA:

All matters under "Consent" are considered by the Planning Commission to be routine and will be enacted by one motion. Any Planning Commission member may, however, remove an item by request.

- 1. <u>LS-20433</u>, (Lot-Split) (CD-9) Location: West of the southwest corner of East 37th Place South and South Rockford Avenue
- 2. <u>LS-20434</u>, (Lot-Split) (CD-1) Location: East of the northeast corner of North Cincinnati Avenue and East Queen Street (Related to Items 3 & 4)
- 3. <u>LC-324</u>, (Lot-Combination) (CD-1) Location: East of the northeast corner of North Cincinnati Avenue and East Queen Street (Related to Item 2)
- 4. <u>LC-325</u>, (Lot-Combination) (CD-1) Location: East of the northeast corner of North Cincinnati Avenue and East Queen Street (Related to Item 2)
- 5. <u>LS-20435</u>, (Lot-Split) (CD-1) Location: North of northeast corner of North Cincinnati Avenue and East Queen Street (Related to Items 6 & 7)
- 6. <u>LC-326</u>, (Lot-Combination) (CD-1) Location: North of northeast corner of North Cincinnati Avenue and East Queen Street (Related to Item 5)
- 7. <u>LC-327</u>, (Lot-Combination) (CD-1) Location: Northeast corner of North Cincinnati Avenue and East Queen Street (Related to Item 5)

- 8. <u>LC-342</u>, (Lot-Combination) (CD-5) Location: Northwest corner of East 23rd Street South and South 67th East Avenue
- 9. <u>LS-20439</u>, (Lot-Split) (CD-6) Location: North of the northwest corner of North Birmingham Place and East Pine Street North
- 10. <u>LS-20438</u>, (Lot-Split) (CD-2) Location: Southeast corner of South 26th West Avenue and West 78th Street South
- 11. <u>LS-20441</u>, (Lot-Split) (CD-2) Location: South of the southwest corner of East 91st Street South and South Delaware Avenue (Related to Item 13)
- 12. <u>LS-20440</u>, (Lot-Split) (CD-2) Location: South of the southwest corner of East 91st Street South and South Delaware Avenue (Related to Item 13)
- 13. <u>LC-344</u>, (Lot-Combination) (CD-2) Location: South of the southwest corner of East 91st Street South and South Delaware Avenue (Related to Items 11 and 12)
- 14. <u>LS-20422</u>, (Lot-Split) (CD-9) Location: Northwest corner of East 30th Street South and Woodward Boulevard
- 15. <u>**PUD 218-A**</u> Plat Waiver, (CD 9) Location: Southeast corner of South Yorktown Avenue and East 21st Street

CONSIDERATION OF ITEMS REMOVED FROM THE CONSENT AGENDA:

PUBLIC HEARINGS:

- <u>LS-20437</u>, (Lot-Split) (CD-9) Waiver of Subdivision Regulations, Location: East of the southeast corner of South Florence Avenue and East 28th Street South (Related to Item 17)
- 17. <u>LC-343</u>, (Lot-Combination) (CD-9) Location: East of the southeast corner of South Florence Avenue and East 28th Street South (Related to Item 16)
- 18. <u>**Regal Industrial Park**</u> (9403) (CD 6) Minor Subdivision Plat, Location: East of South 145th East Avenue, South of East Admiral Place (continued from June 1, 2011).
- <u>CZ-407/PUD-566-A Bill Breisch</u>, Location: Northwest corner of West 41st Street and South 57th West Avenue, Requesting CS/OL/RS/PUD-566 TO AG/CS/OL/PUD-566-A and Major Amendment, (County) (Applicant is requesting a Continuance to July 6, 2011) (Continued from 6/1/11).

OTHER BUSINESS

20. Discussion City Council Consensus 2011-12

21. Commissioners' Comments

ADJOURN

CD = Council District

NOTE: If you require special accommodation pursuant to the Americans with Disabilities Act, please notify INCOG (918) 584-7526. Exhibits, Petitions, Pictures, etc., presented to the Planning Commission may be received and deposited in case files to be maintained at Land Development Services, INCOG. Ringing/sound on all <u>cell phones</u> and <u>pagers</u> must be turned off during the Planning Commission.

Visit our website at <u>www.tmapc.org</u>

TMAPC Mission Statement: The Mission of the Tulsa Metropolitan Area Planning Commission (TMAPC) is to provide unbiased advice to the City Council and the County Commissioners on development and zoning matters, to provide a public forum that fosters public participation and transparency in land development and planning, to adopt and maintain a comprehensive plan for the metropolitan area, and to provide other planning, zoning and land division services that promote the harmonious development of the Tulsa Metropolitan Area and enhance and preserve the quality of life for the region's current and future residents.



2 West Second Street Suite 800 | Tulsa, OK 74103 | 918.584.7526 | www.TMAPC.org

A G E N D A Tulsa Metropolitan Area Planning Commission

TRAINING SESSION

INCOG Two West 2nd Street, Suite 800 Large Conference Room/North

Wednesday, June 15, 2011 12:00 p.m.

CONSIDER, DISCUSS AND/OR TAKE ACTION ON:

1. Discussion on TMAPC Code of Ethics/John Dix

Adjourn

Please visit our website at <u>www.tmapc.org</u>

If you require special accommodation pursuant to the Americans with Disabilities Act, please notify INCOG (918) 584-7526



2 West Second Street Suite 800 | Tulsa, OK 74103 | 918.584.7526 | www.TMAPC.org

AGENDA

Tulsa Metropolitan Area Planning Commission

WORK SESSION

175 East 2nd Street, 2nd Level, One Technology Center Tulsa City Council Chamber Wednesday, June 15, 2011 – 1:45 p.m.* (*Or immediately following adjournment of the TMAPC Meeting)

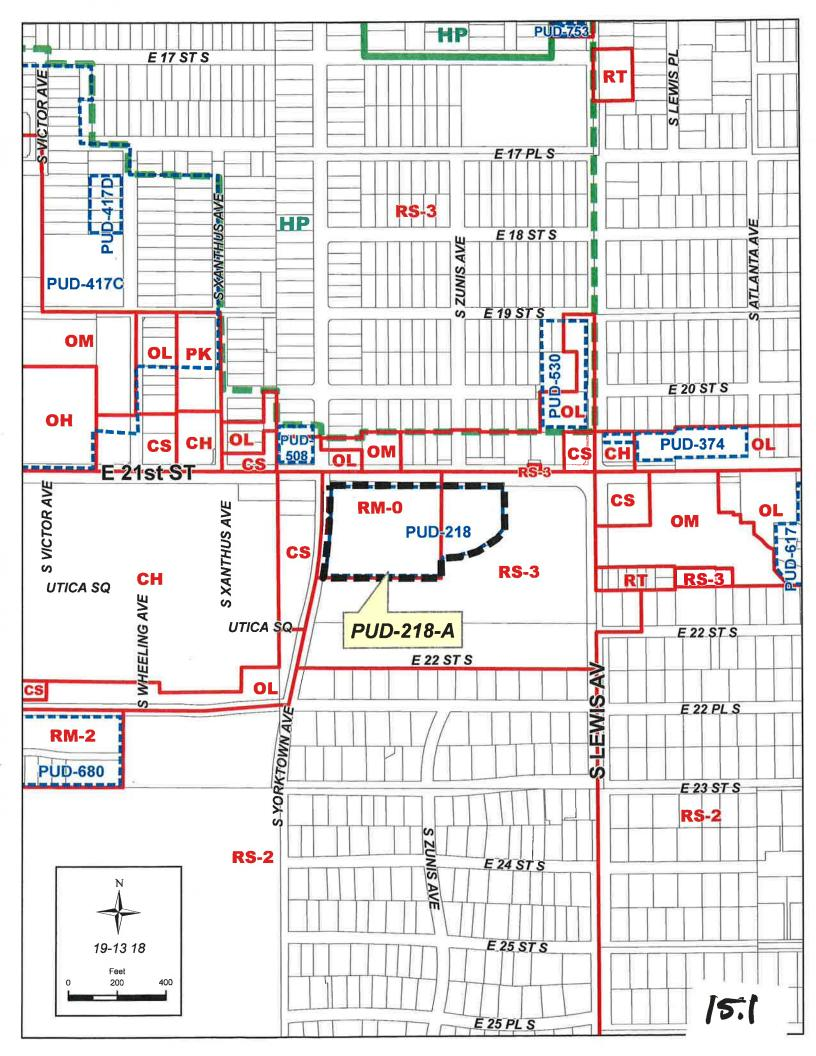
CONSIDER AND DISCUSS:

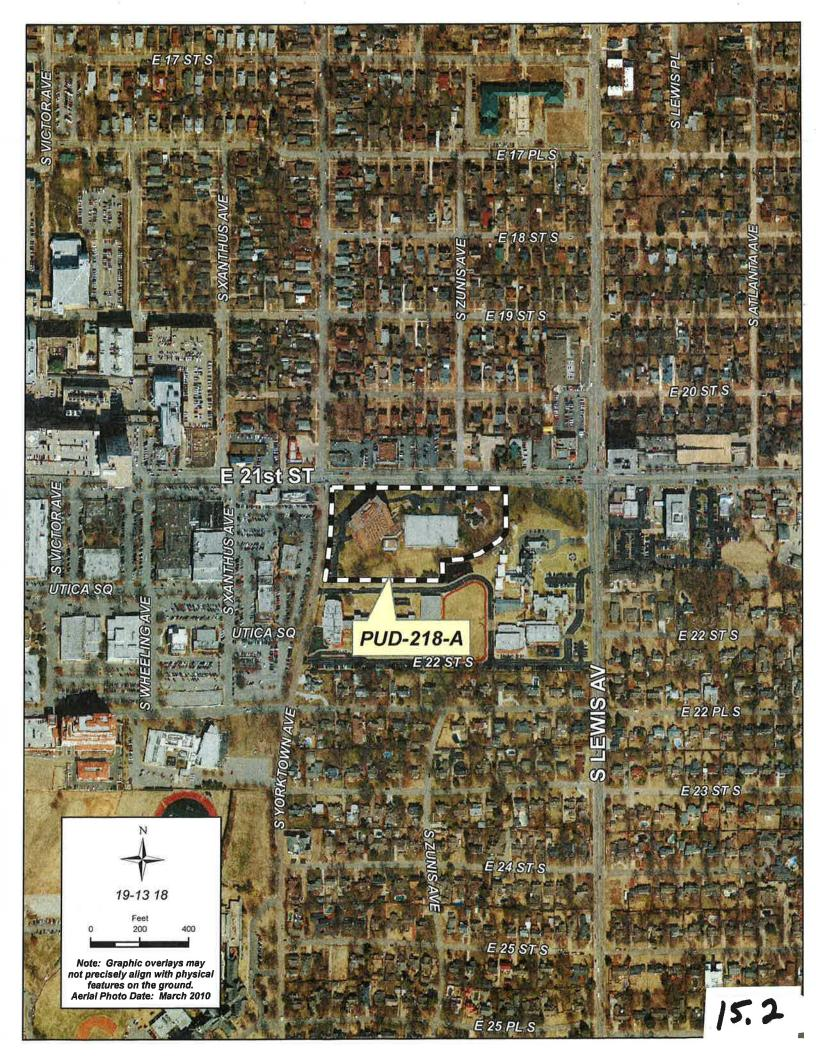
1. Discussion Major Street and Highway Plan/staff.

Adjourn.

Visit our website at <u>www.tmapc.org</u>

If you require special accommodation pursuant to the Americans with Disabilities Act, please notify INCOG (918) 584-7526





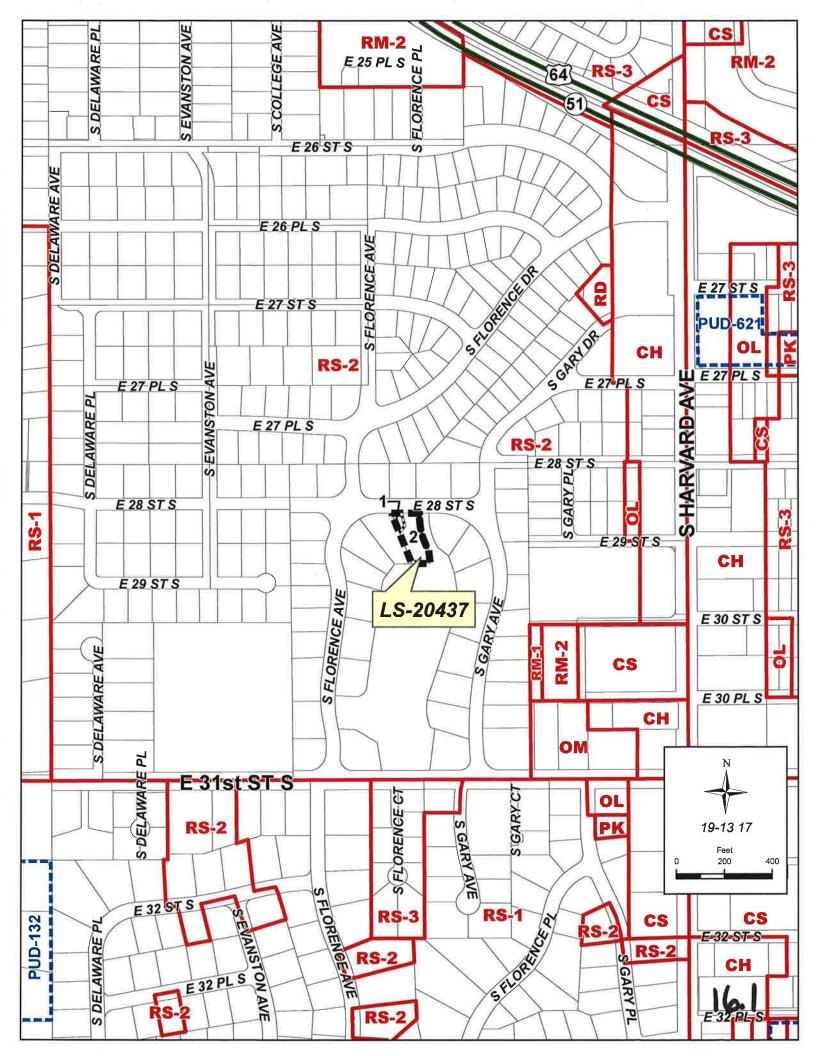
<u>**PUD 218 A –**</u> Plat Waiver for Cell Tower

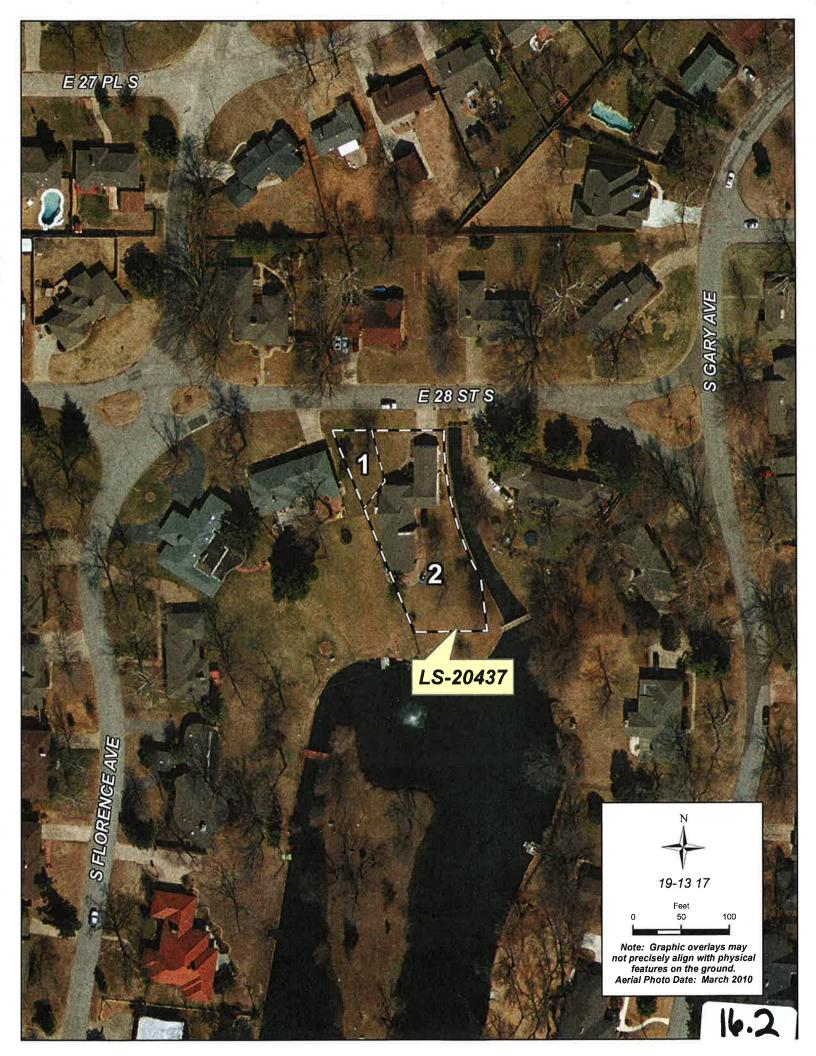
Southeast corner of South Yorktown Avenue and East 21st Street (CD 9)

The platting requirement is being triggered by PUD 218 A to allow an antenna and supporting structure.

It is the policy of TMAPC to waive the platting requirement for the cell tower use (Use Unit 4 public protection and utility facilities/antennas and supporting structures). Therefore, staff can recommend **Approval** of the requested plat waiver. The TMAPC approved the major amendment to allow the tower at the June 1, 2011 meeting.







LOT-SPLIT FOR WAIVER OF SUBDIVISION REGULATIONS

June 15, 2010

LS-20437 Dana Dillon, (9317) (RS-2) (CD9) East of the Southeast corner of East 28th Street South and South Florence Avenue

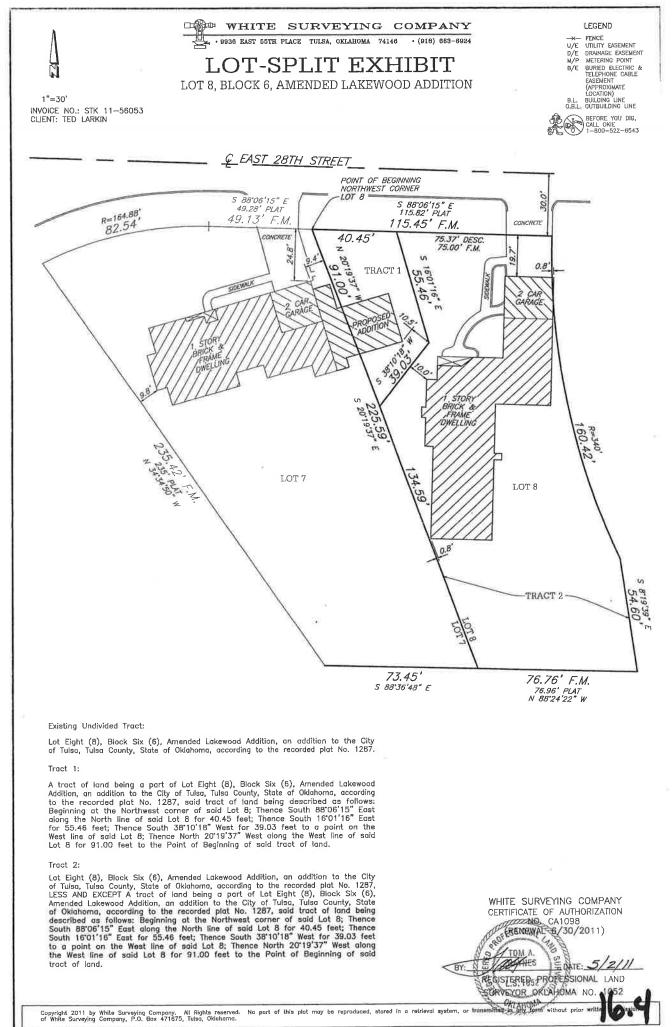
The Lot-split proposal is to split an existing RS-2 tract into two tracts.

One of the resulting tracts would have more than three side lot lines as required by the Subdivision Regulations. The applicant is requesting a waiver of the *Subdivision Regulations* that no tract have more than three side lot lines.

The other lot is apart of a lot-combination application that is dependent on the waiver being granted by the TMAPC.

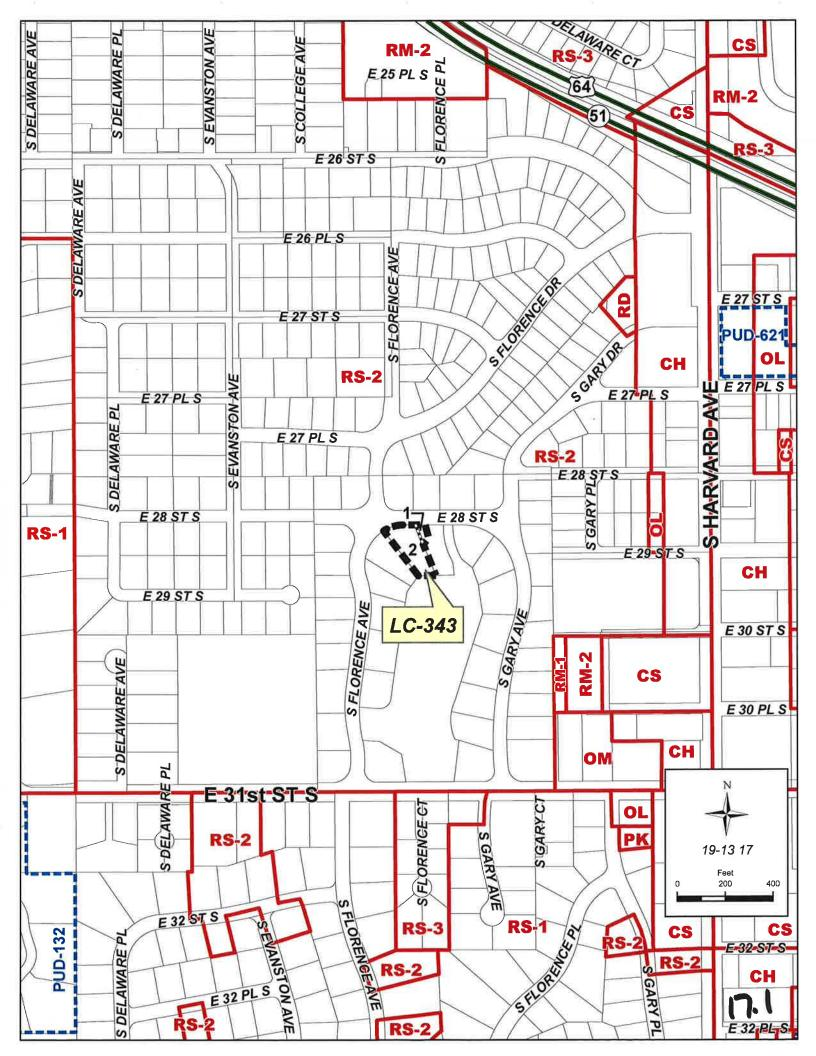
The Technical Advisory Committee expressed no concerns at 6/2/2011 TAC Meeting.

Staff believes this lot-split would not have an adverse affect on the surrounding properties and recommends **APPROVAL** of the waiver of *Subdivision Regulations* and of the lot-split.



AIS - S:\01287\8008\L007\56053LS11.dwg 04/27/11

053L511.dwg 04/27/11





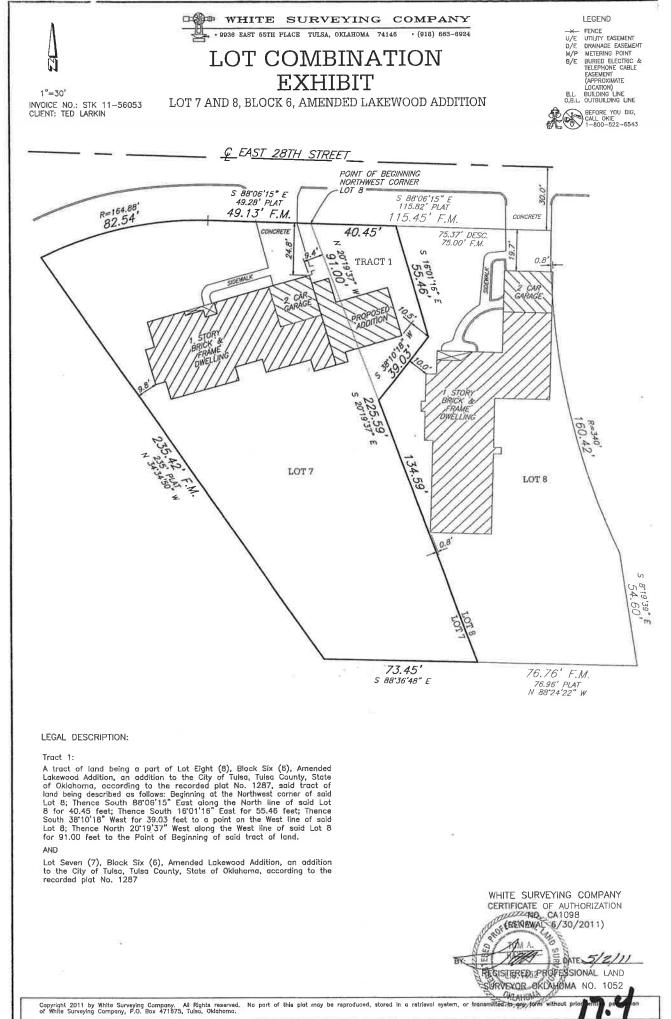
June 15, 2010

LC-343 Dana Dillon, (9317) (RS-2) (CD9) East of the Southeast corner of East 28th Street South and South Florence Avenue

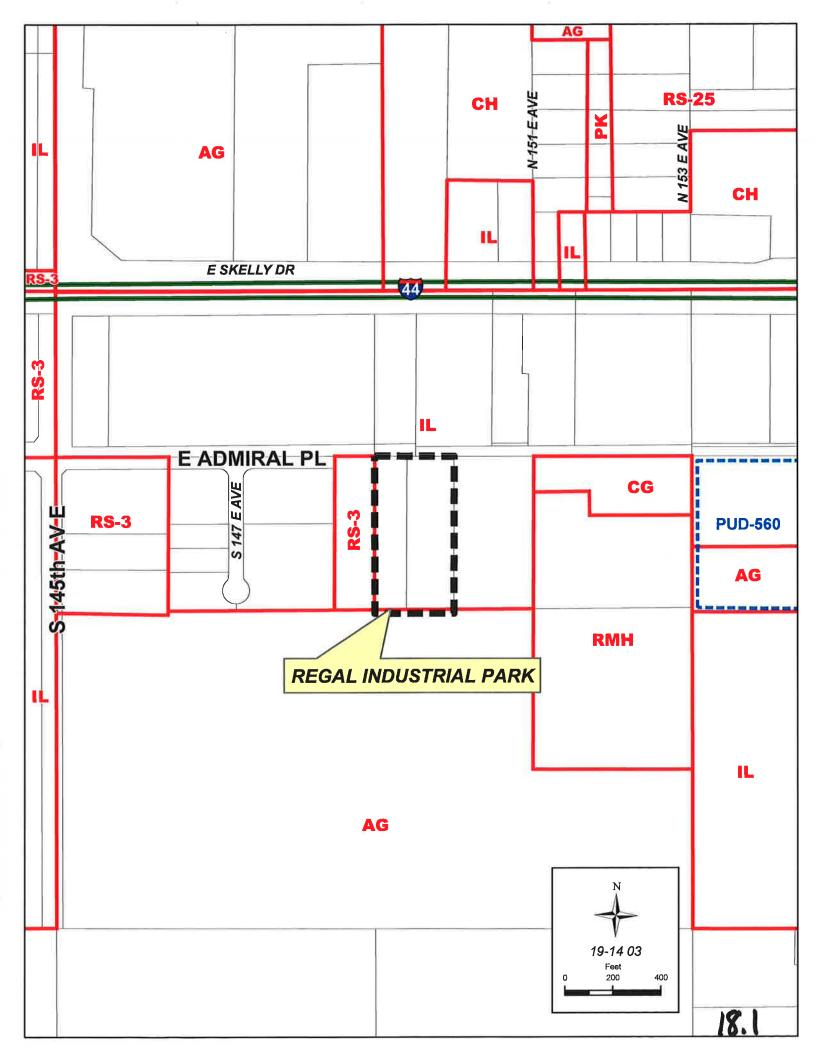
The Lot-combination proposal is too combined two RS-2 tracts together.

The Lot-combination approval is reliant on a waiver of the subdivision regulations being granted for LS-20437 to allow a lot with more than three side lot lines.

Staff believes this lot-combination would not have an adverse affect on the surrounding properties and recommends **APPROVAL**.



AJS - S. 01287 8008 L007 56053LC11.dwg 04/27/11





MINOR SUBDIVISION PLAT

<u>Regal Industrial Park - (9403)</u> (CD 6) East of East 145th Avenue, South of East Admiral Place

This plat consists of 1 Lot, 1 Block, on 4.81 acres.

The following issues were discussed April 21, 2011 and June 2, 2011, at the Technical Advisory Committee (TAC) meetings:

- **1. Zoning:** The property is zoned IL (industrial light).
- 2. Streets: Access cannot exceed 36 feet. Remove sidewalk note from face of plat. Modify sidewalk section to reflect one lot, one block. Delete reference to minor streets.
- 3. Sewer: The sanitary sewer main extension must be completed before the plat can be filed of record. Plans have been approved, through the IDP (Infrastructure Development Plan) process, for the required sanitary sewer mainline.
- 4. Water: If an internal water main extension line is needed then a 20 foot restrictive waterline easement will be required. An existing 12 inch water line fronts the property.
- Storm Drainage: The face of plat should not have contours, water spicket, 5. electric box, fences and other such features shown on it. Add "Cooley Creek" to the floodplain label. The floodplain must be plotted on the plat by using actual elevations of the 100 year regulatory water surface elevation (WSE), and existing ground elevations on the site. The overland drainage easement for the floodplain should extend an additional 20 feet outside and adjacent to the floodplain. Drainage flowing onto the site from the southeast is public drainage, and must be conveyed across the site in a public drainage system with its required easements. It is not possible to discern the location of this system, because no conceptual drainage system was shown on the conceptual plan sheet. If construction will be in the floodplain, then compensatory storage and its related easement will be required. Standard language for compensatory storage easement should be added, if buildings or other fil materials will be placed in the floodplain. The conceptual plan is deficient in this area of information.

- 6. Utilities: Telephone, Electric, Gas, Cable, Pipeline, Others: No comment.
- 7. Other: Fire: Fire hydrant will need to be located within 400 feet of any part of a non-sprinkled building and within 600 feet of any part of a sprinkled building. Fire department access roads will need to be 20 feet wide minimum. Number of fire hydrants will be dependant on the size and type of the structure. If gated Knox access will be required. **GIS:** On sheet one at the top of the sheet above "Regal Industrial Park" state what kind of plat this is. On the face of the plat trim the graphics at the top of the sheet so that the lines are not running into the text that describes the subdivision. Add a foot marker to 1649.02 on the face of the plat. Add a leading zero to the degree description on the west side of the property on the face of the plat. On the location map tract number 9 is shown as Foster Addition but should be Foster Resub according to the county assessor map. Note benchmarks and monuments used in making the plat. Submit control data sheet. Clarify points of beginning.

Staff recommends **Approval** of the Minor Subdivision plat subject to the TAC comments and the special and standard conditions below.

Waivers of Subdivision Regulations:

1. None requested.

Special Conditions:

1. The concerns of the public works department and development services staff must be taken care of to their satisfaction.

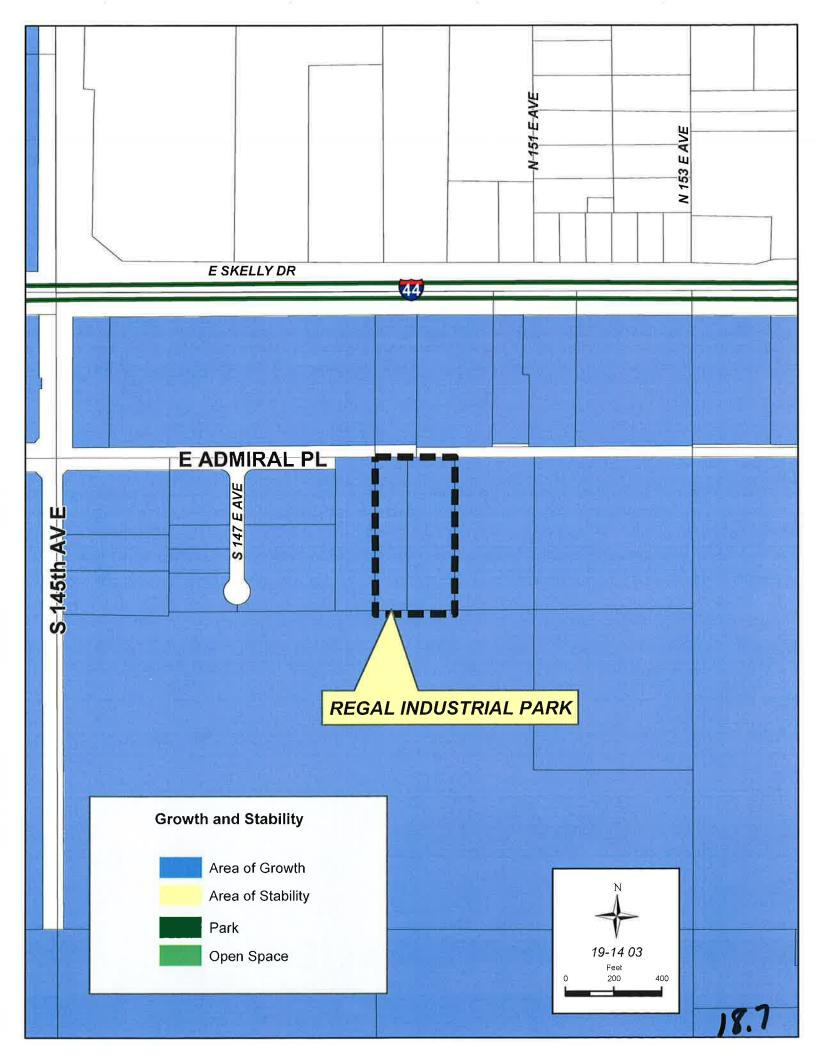
Standard Conditions:

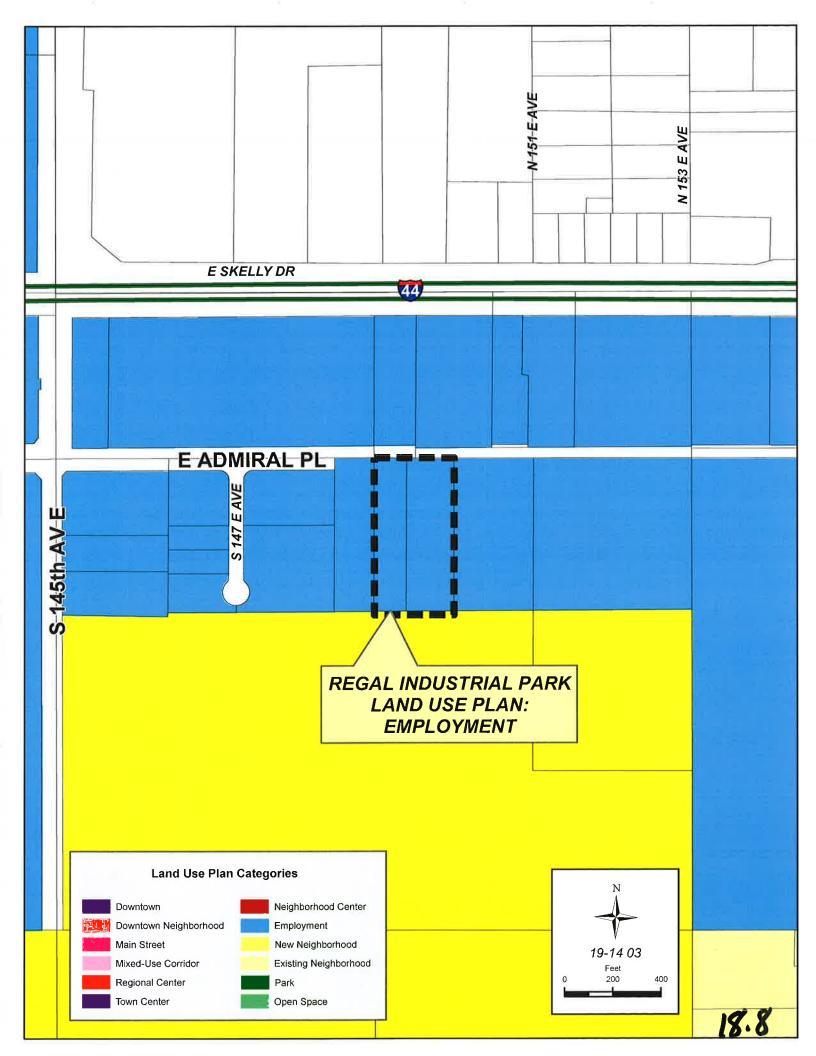
- 1. Utility easements shall meet the approval of the utilities. Coordinate with Subsurface Committee if underground plant is planned. Show additional easements as required. Existing easements shall be tied to or related to property line and/or lot lines.
- 2. Water and sanitary sewer plans shall be approved by the Public Works Department prior to release of final plat. (Include language for W/S facilities in covenants.)
- 3. Pavement or landscape repair within restricted water line, sewer line, or utility easements as a result of water or sewer line or other utility repairs due to breaks and failures shall be borne by the owner(s) of the lot(s).
- 4. Any request for creation of a Sewer Improvement District shall be submitted to the Public Works Department Engineer prior to release of final plat.

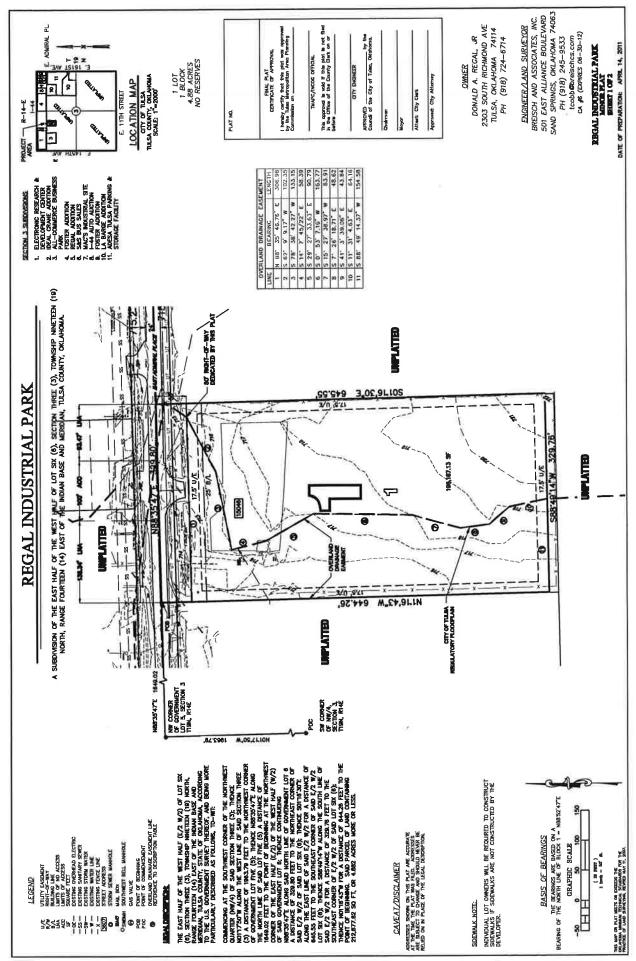
- 5. Paving and/or drainage plans (as required) shall be approved by the Public Works Department.
- 6. Any request for a Privately Financed Public Improvement (PFPI) shall be submitted to the Public Works Department.
- 7. A topography map shall be submitted for review by TAC (Subdivision Regulations). (Submit with drainage plans as directed.)
- 8. Street names shall be approved by the Public Works Department and shown on plat.
- 9. All curve data, including corner radii, shall be shown on final plat as applicable.
- 10. Bearings, or true N/S, etc., shall be shown on perimeter of land being platted or other bearings as directed by the County Engineer.
- 11. All adjacent streets, intersections and/or widths thereof shall be shown on plat.
- 12. It is recommended that the developer coordinate with the Public Works Department during the early stages of street construction concerning the ordering, purchase and installation of street marker signs. (Advisory, not a condition for plat release.)
- 13. It is recommended that the applicant and/or his engineer or developer coordinate with the Tulsa City/County Health Department for solid waste disposal, particularly during the construction phase and/or clearing of the project. Burning of solid waste is prohibited.
- 14. The method of sewage disposal and plans therefor shall be approved by the City/County Health Department. [Percolation tests (if applicable) are required prior to preliminary approval of plat.]
- 15. The owner(s) shall provide the following information on sewage disposal system if it is to be privately operated on each lot: type, size and general location. (This information to be included in restrictive covenants on plat.)
- 16. The method of water supply and plans therefor shall be approved by the City/County Health Department.
- 17. All lots, streets, building lines, easements, etc., shall be completely dimensioned.
- 18. The key or location map shall be complete.
- A Corporation Commission letter, Certificate of Non-Development, or other records as may be on file, shall be provided concerning any oil and/or gas wells before plat is released. (A building line shall be shown on plat on any wells not officially plugged. If plugged, provide plugging records.)
- 20. A "Letter of Assurance" regarding installation of improvements shall be

provided prior to release of final plat. (Including documents required under 3.6.5 Subdivision Regulations.)

- 21. Applicant is advised of his responsibility to contact the U.S. Army Corps of Engineers regarding Section 404 of the Clean Waters Act.
- 22. All other Subdivision Regulations shall be met prior to release of final plat.
- 23. All PUD standards and conditions shall be included in the covenants of the plat and adequate mechanisms established to assure initial and continued compliance with the standards and conditions.
- 24. Private streets shall be built to City or County standards (depending upon the jurisdiction in which the plat is located) and inspected and accepted by same prior to issuance of any building permits in the subdivision.

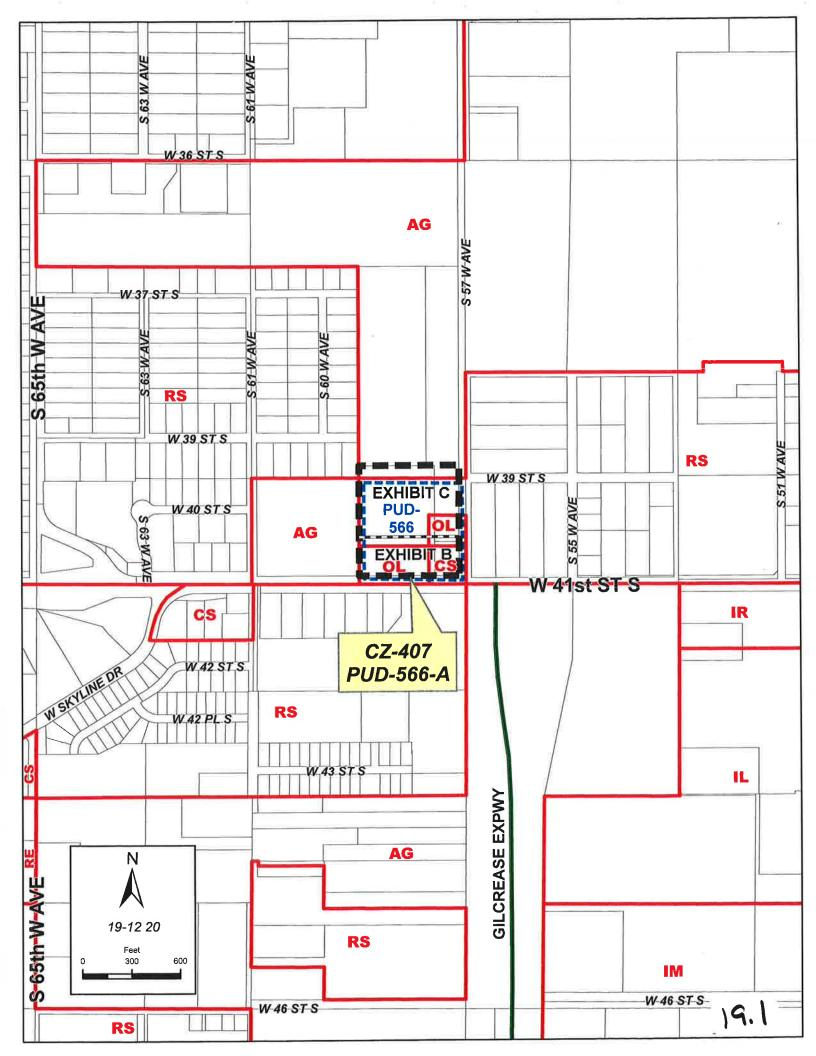






HAI HERBERT THREATH 'SALA' "SALA' "BARANA THEMASA" IN SCHWARE INTO





Huntsinger, Barbara

From: Sent: To: Subject: Alberty, Wayne Thursday, June 09, 2011 10:35 AM Huntsinger, Barbara FW: PUD-566 Hearing

From: Rex D. Goad [mailto:rgoad@tulsarealtors.com] Sent: Thursday, June 09, 2011 10:29 AM To: Alberty, Wayne Subject: PUD-566 Hearing

Wayne, This is to confirm that we are requesting a postponement for Herman PUD until the 6th of July. We will be present at the June 15th hearing in case we are needed to explain this postponement. This postponement was suggested by County Commissioner Karen Keith. Thanks for your help. Sincerely, Bill Breisch

Rex Goad Sales and Leasing Montie Box Co. 11E. Broadway Sand Springs,Ok.74063 Office:918-245-2505 Cell:918-852-2305 Fax:918-241-4638 rgoad@tulsarealtors.com

CITY COUNCIL CONSENSUS 2011-12

A CONSENSUS DIRECTING THE TULSA METROPOLITAN AREA PLANNING COMMISSION TO HOLD PUBLIC HEARINGS, ANALYZE AND RECOMMEND TO THE CITY COUNCIL ORDINANCE AMENDMENTS TO THE ZONING CODE OF THE CITY OF TULSA TO ALLOW FOR OIL AND GAS DRILLING INSIDE THE CITY LIMITS OF THE CITY OF TULSA.

WHEREAS, the public's health, safety, and welfare is the City of Tulsa's highest priority;

WHEREAS, the City of Tulsa approved a new ordinance allowing drilling for oil and gas inside the city limits of the city of Tulsa;

WHEREAS, the Oil and Gas Ordinance (Tulsa Revised Ordinances, Title 42-A) references the Board of Adjustment permitting oil and gas drilling in the City of Tulsa by grant of a special exception. However, the City of Tulsa Zoning Code (Title 42, Section 1202 of the Tulsa Revised Ordinances) does not currently grant the Board of Adjustment this authority;

WHEREAS, pursuant to 42 T.R.O. §1702, the Tulsa Metropolitan Area Planning Commission should hold a public hearing on amending Title 42, Section 1202 to grant the Board of Adjustment the authority to permit oil and gas drilling on properties within the City.

THEREFORE; BE IT ORDAINED BY THE CITY COUNCIL OF THE CITY OF TULSA:

Section 1. The City Council requests Tulsa Metropolitan Area Planning Commission to hold public hearings, analyze, and provide their report and recommendation to the City Council regarding:

A) whether the City of Tulsa Zoning Code should be amended to allow the Board of Adjustment to grant special exceptions to allow oil and gas drilling within the city limits of the city of Tulsa;

B) whether the City of Tulsa Zoning Code should be further amended to address additional zoning issues arising out of the implementation of Title 42A of the Tulsa Revised Ordinances.

Section 2. The City Council requests Tulsa Metropolitan Area Planning Commission provide a report on their progress in evaluating this issue no later

than August 1, 2011, including a timeline for submitting proposed ordinance amendments to the Council.

Section 3. The Council Secretary is hereby directed to send a copy of this consensus to the Tulsa Metropolitan Area Planning Commission within two (2) business days after it is signed by the Chair.

Adopted by the Council this <u>2.4</u> day of <u>Mau</u> 2011.

Maria Barnes Chairman of the Council

ATTEST: Secretary of the City Council

Approved:

Council Attorney

QJ.